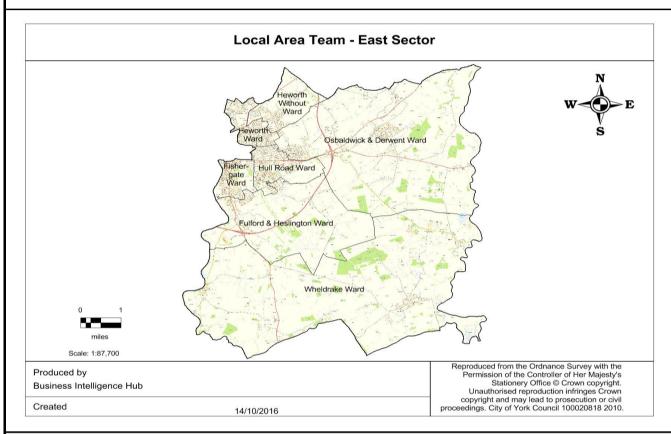
# YORK

# **York Summary**

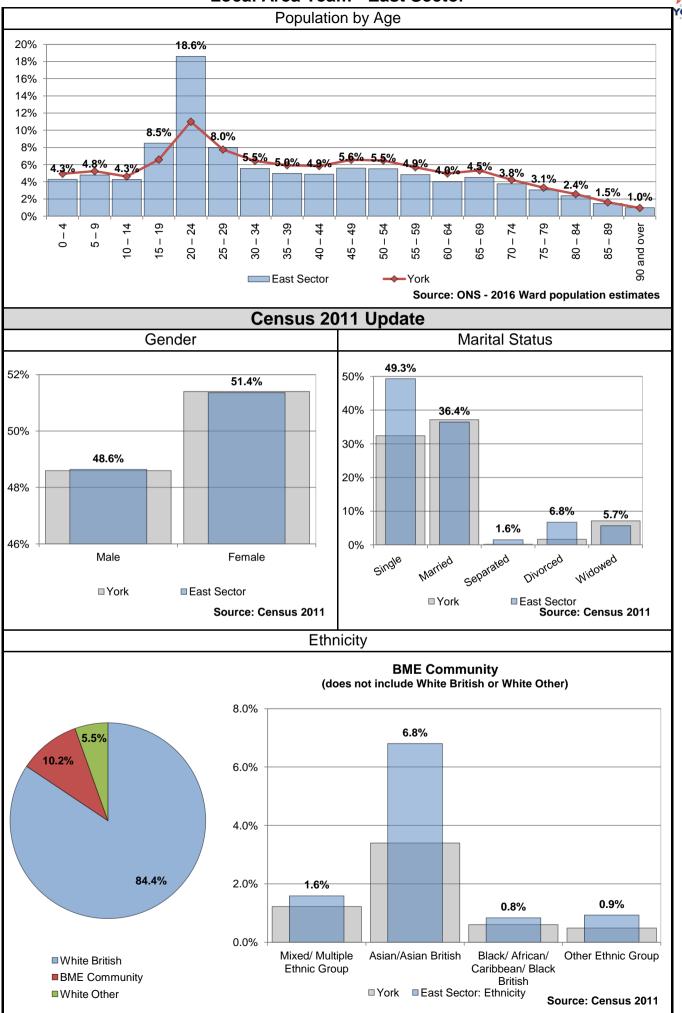
- York has 208,367 residents with 5.7% from a black and minority ethnic community group.
   83.9% are in good health, with 15.3% stating that they have some limitation in day to day activities.
- 66% own their own home, either outright or with a mortgage, 18% are private renters and 14% are social tenants. There are 7,614 Council Houses in York.
- 73.5% of residents have a Level 1 4 qualification, of which 62.9% are, at least, qualified to Level 2, but 18.0% have no qualifications at all.
- 9.7% of children are in child poverty (7.8% of children live in a household where a parent or guardian claims an out-of-work benefit) and there are 11.5% of households in fuel poverty.
- 1.7% of the working population (aged 16-64) claim out of work benefits and 0.2% claim job seekers allowance.

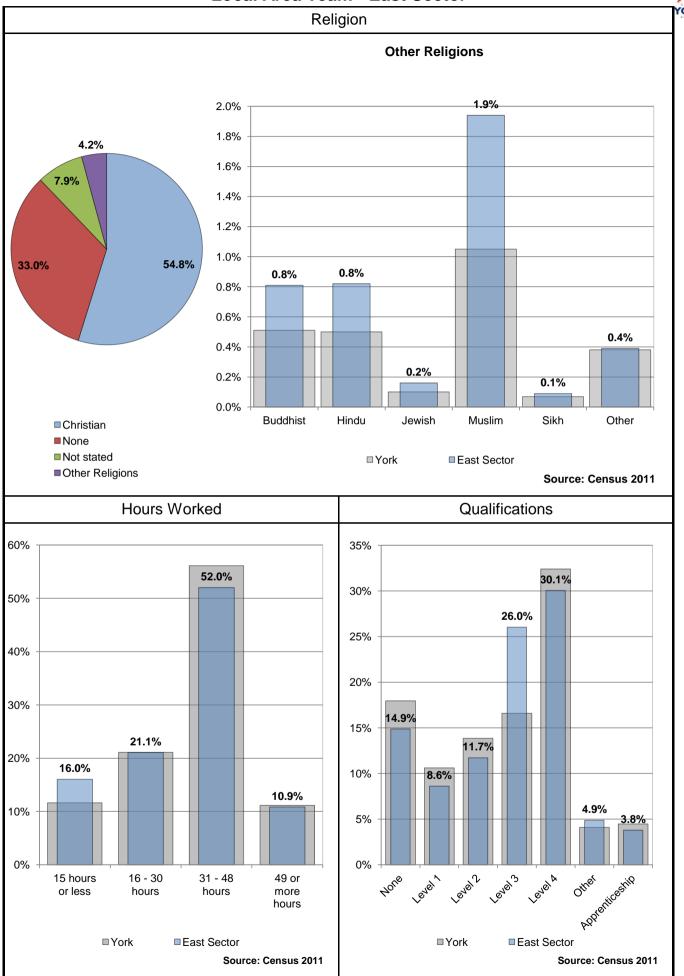


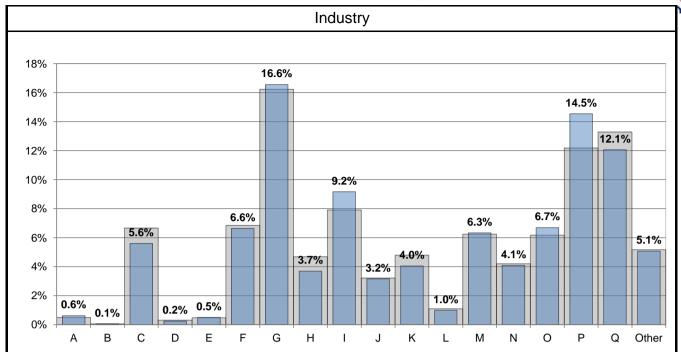
# **East Sector Summary**

Includes the following wards: Fishergate, Fulford and Heslington, Heworth, Heworth Without, Hull Road, Osbaldwick and Derwent and Wheldrake.

- The East Sector has 59,687 residents with 10.2% from a black and minority ethnic community group. 85.5% are in good health, with 13.8% stating that they have some limitation in day to day activities.
- 63% own their own home, either outright, with a mortgage or shared ownership, 23% are private renters and 13% are social tenants. There are 2,127 Council Houses, which is 27.94% of York's total.
- 76.4% of residents have a Level 1 4 qualification, of which 67.8% are, at least, qualified to Level 2, but 14.9% have no qualifications at all.
- 10.8% of children are in child poverty (7.4% of children live in a household where a parent or guardian claims an out-of-work benefit and there are 13.1% of households in fuel poverty.
- 1.5% of the working population claim out of work benefits and 0.2% claim job seekers allowance.





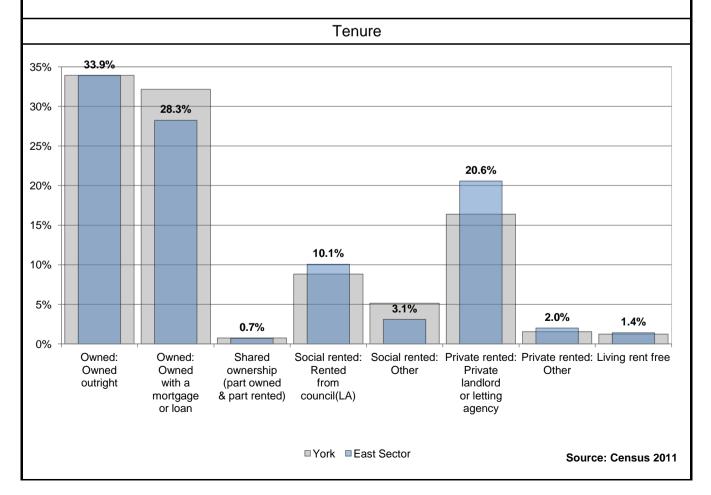


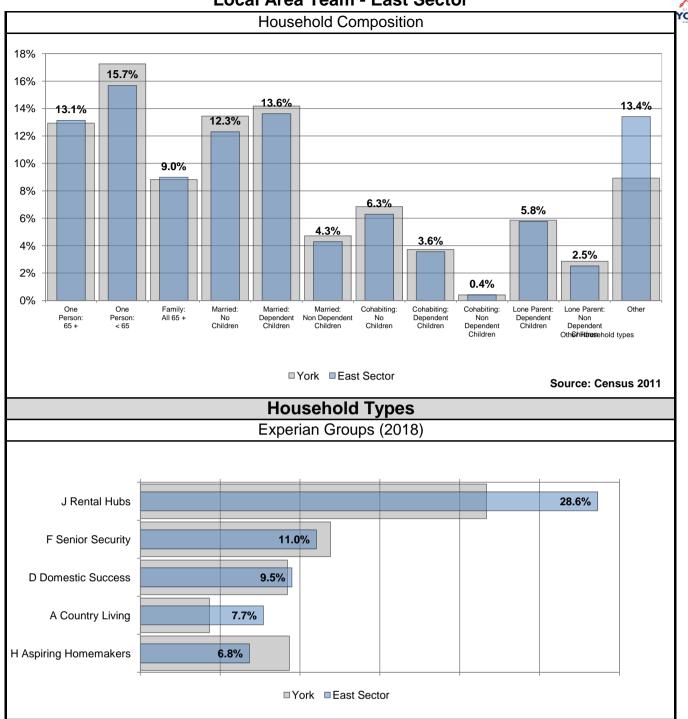
A: Agriculture, forestry and fishing, B: Mining and quarrying, C: Manufacturing, D: Electricity, gas, steam and air conditioning supply, E: Water supply; sewerage, waste management and remediation activities, F: Construction

G: Wholesale and retail trade; repair of motor vehicles and motor cycles, H: Transport and storage, I: Accommodation and food service activities, J: Information and communication, K: Financial and insurance activities, L: Real estate activities

M: Professional, scientific and technical activities, N: Administrative and support service activities, O: Public administration and defence; compulsory social security, P: Education, Q: Human health and social work activities











## **Poverty**

# Percentage of children who live in households where a parent or guardian claimed an out-of-work benefit.

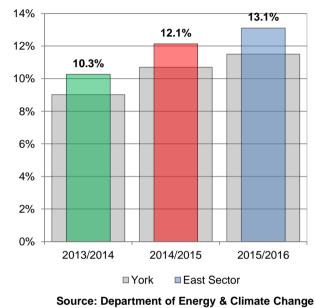


#### **Fuel Poverty**

The Low Income High Costs indicator is a twin indicator consisting of:

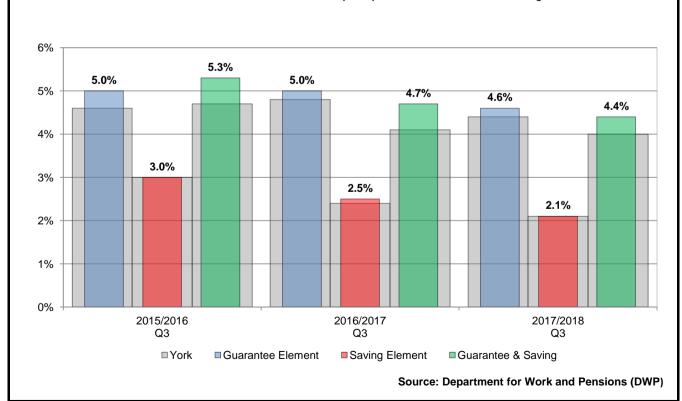
- the number of households that have both low incomes and high fuel costs: and
- high fuel costs; and
  the depth of fuel poverty amongst these fuel poor households.

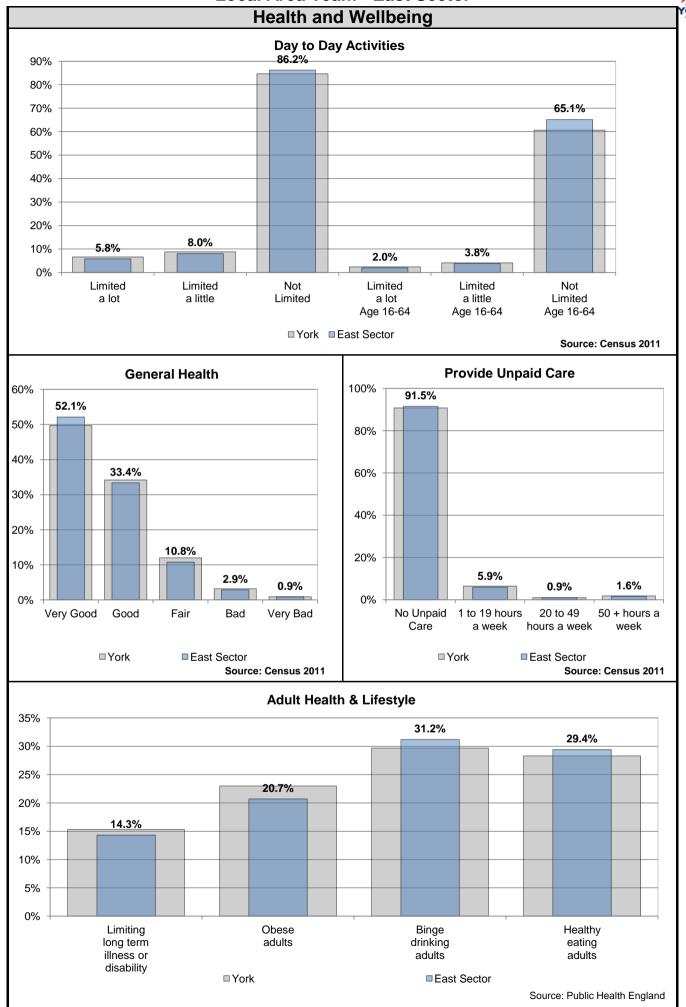
This is measured through a fuel poverty gap which represents the difference between the required fuel costs for each household and the median required fuel costs.

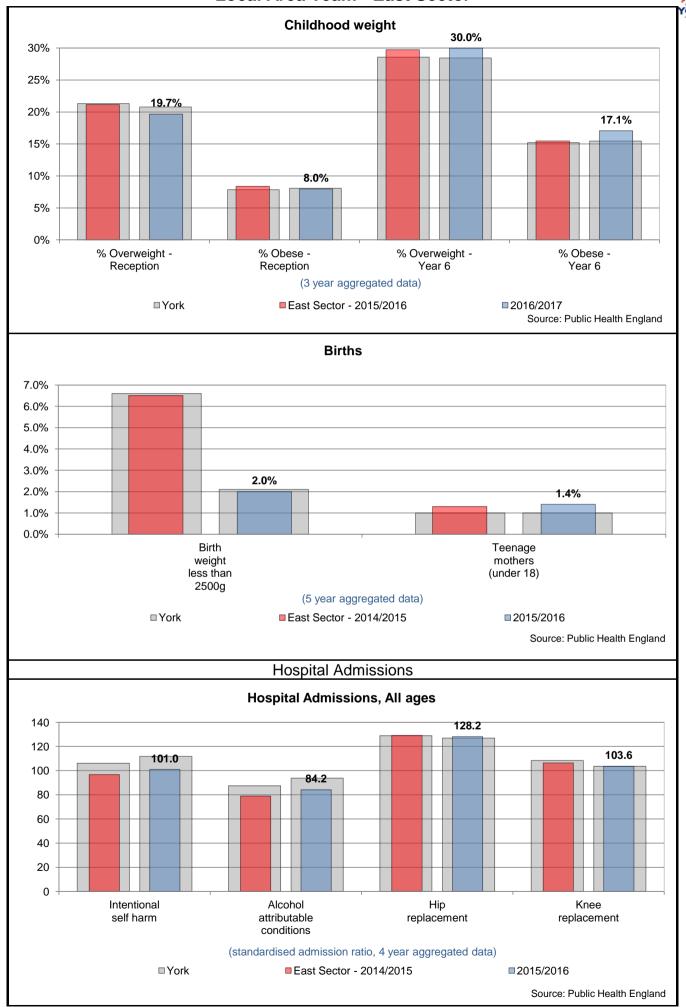


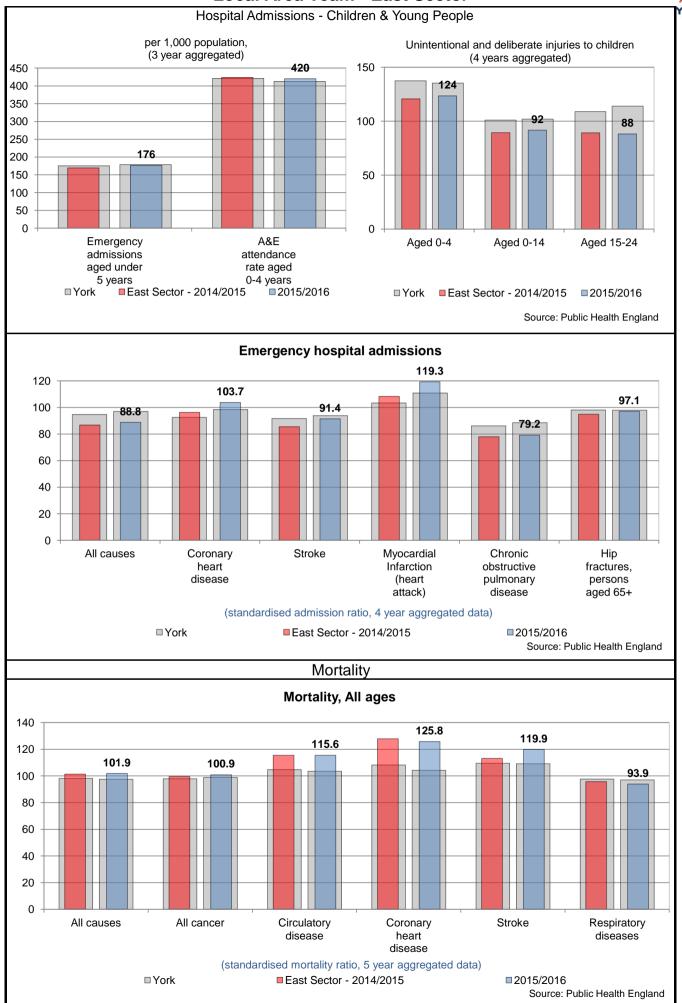
#### **Pension Credit**

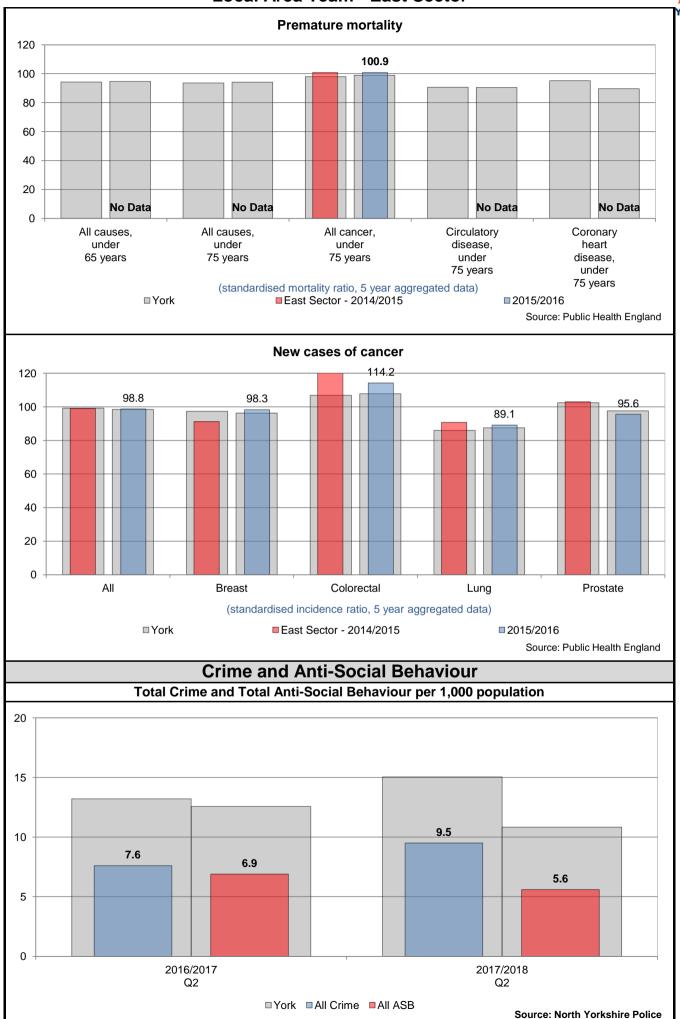
Pension Credit is an income-related benefit made up of 2 parts - Guarantee Credit and Savings Credit.

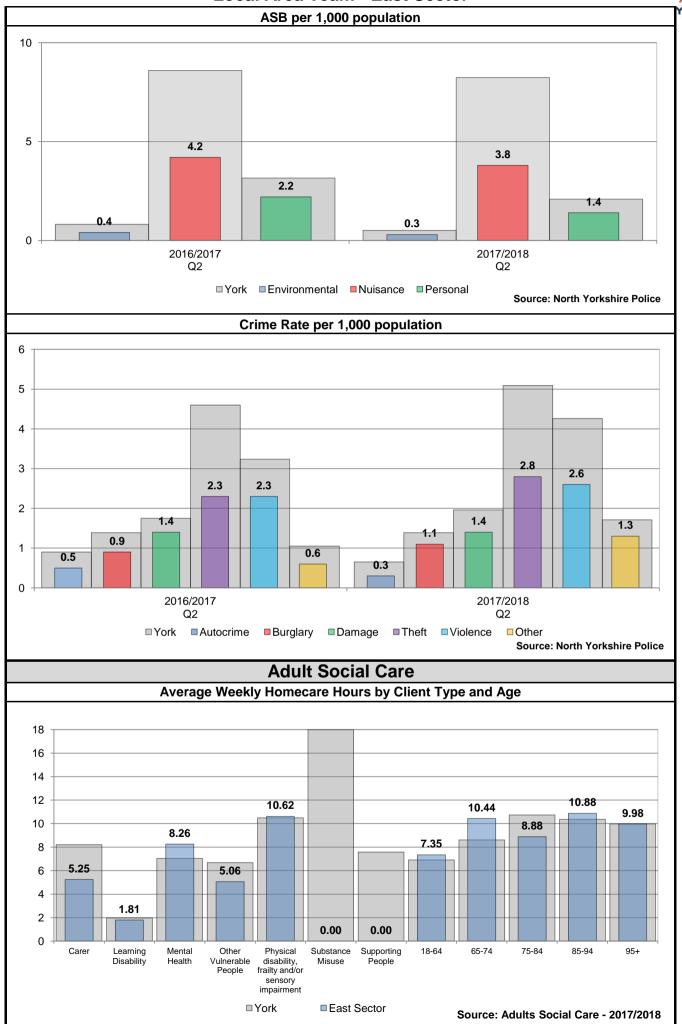


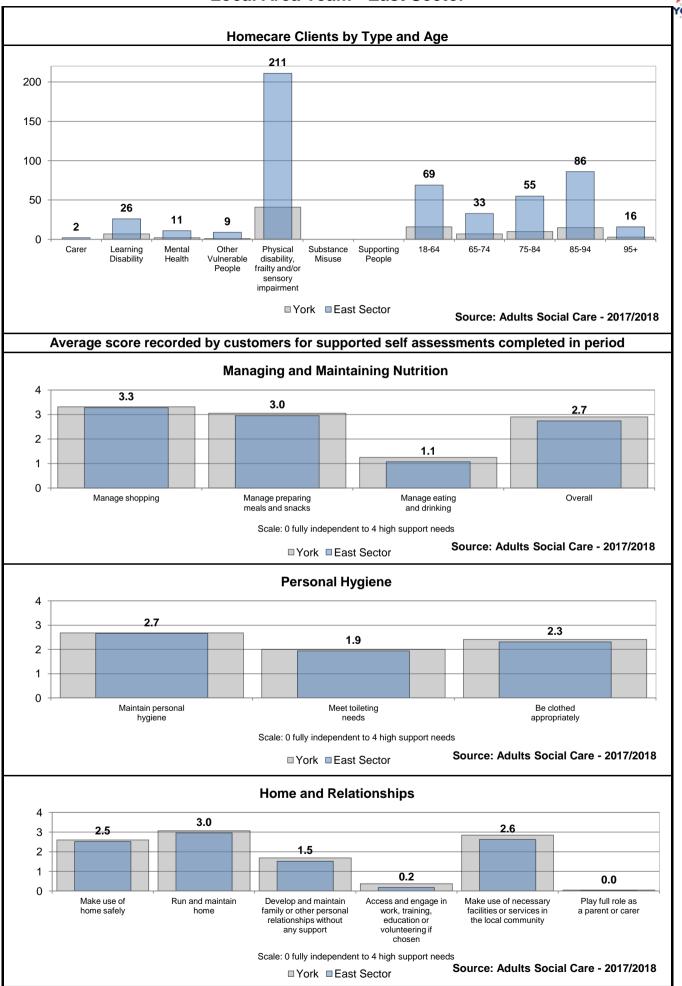




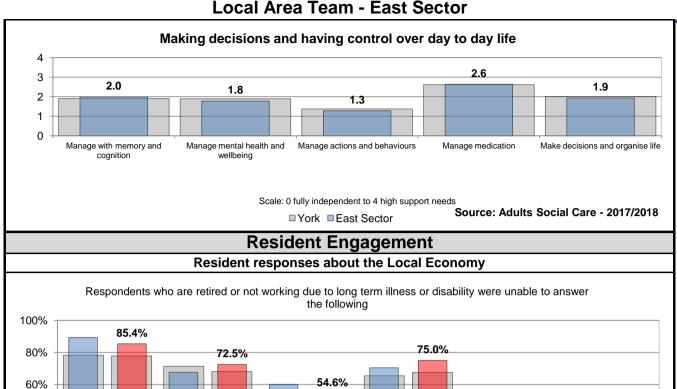












NB - Number of responses varies for each question

work inside

York area

agree their

skills and

qualifications

are suited to

iobs available

■ York

40%

20%

0%

Source: Talkabout Survey - Q1 + Q3 2017/2018

42.0%

agree the

Council and

its partners

are helping to

create jobs in

the city

40.9%

agree the

Council and

its partners

are supporting

economic

growth

#### Resident satisfaction responses about their Local Area Respondents were asked to consider their Local Area as the area within 15-20 minutes walking distance from their home 95.0% 100% 90.1% 91.5% 82.4% 77.1% 75.7% 80% 69.8% 60% 40% 20% 0% that York their local it is important they belong their local area is their local area is it is important they can influence that residents is a safe to feel part of to their a place where a good place for decisions in their area as a city to place to live their local area local area people from children and can influence local area young different decisions in backgrounds people to grow up their local area get on well together ■ East Sector - Q1 ■ York NB - Number of responses varies for each question Source: Talkabout Survey - Q1 + Q3 2017/2018

disagree that to

develop their

career need to

commute out

of York

■ East Sector - Q1

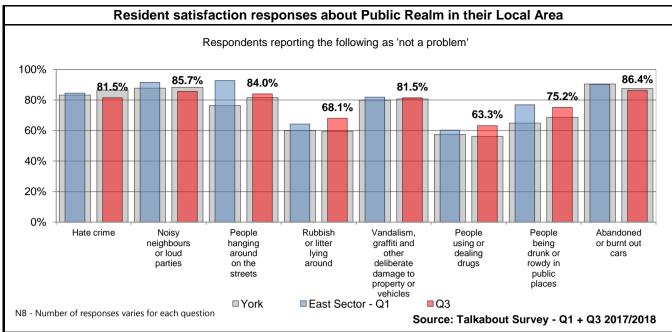
disagree that

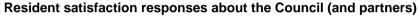
to continue

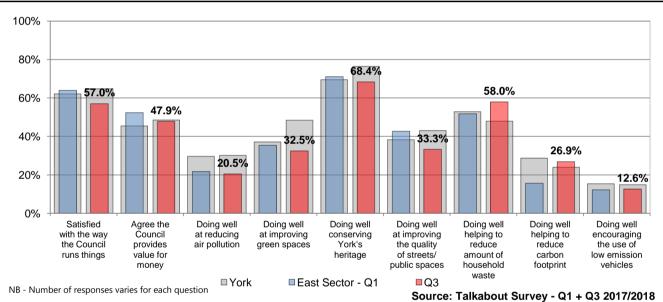
working in

York, they will have

to retrain







#### **Experian Groups**

#### J Rental Hubs

Aged 18-35, private renting, singles and sharers, urban locations, young neighbourhoods.

#### F Senior Security

Elderly singles and couples, homeowners, comfortable homes, additional pensions above state, don't like new technology.

#### **D Domestic Success**

Families with children, upmarket suburban homes, owned with a mortgage, 3 or 4 bedrooms, high internet use.

#### **A Country Living**

Rural locations, well-off homeowners, attractive detached homes, higher self-employment, high car ownership.

#### H Aspiring Homemakers

Younger households, full-time employment, private suburbs, affordable housing costs, starter salaries.